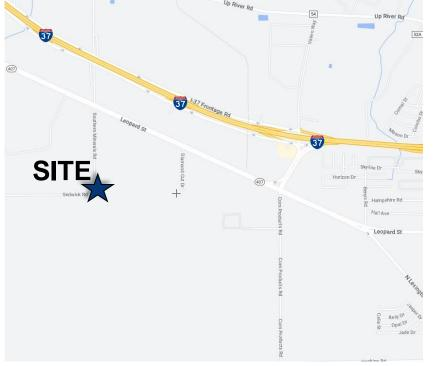




PROPERTY SUMMARY

- Approx. 12,850 SF Total
 - Approx. 2,000 SF Office
 - Approx. 5,600 SF Shop 1
 - Approx. 1,250 SF Wash Bay
 - Approx. 4,000 SF Shop 2
- 4 OH Doors, (2) 12' x 14', (2) 14' x 14'
- 3 Phase Electrical
- 20' Clear Ceiling Height
- 1, 5-T OH Crane, 15' Hook Height
- Approx. 2.31 AC, Partially Stabilized, Fenced and Gated
- Corner Lot with High Visibility
- Zoned IL Light Industrial

\$13,500/Month, NNN



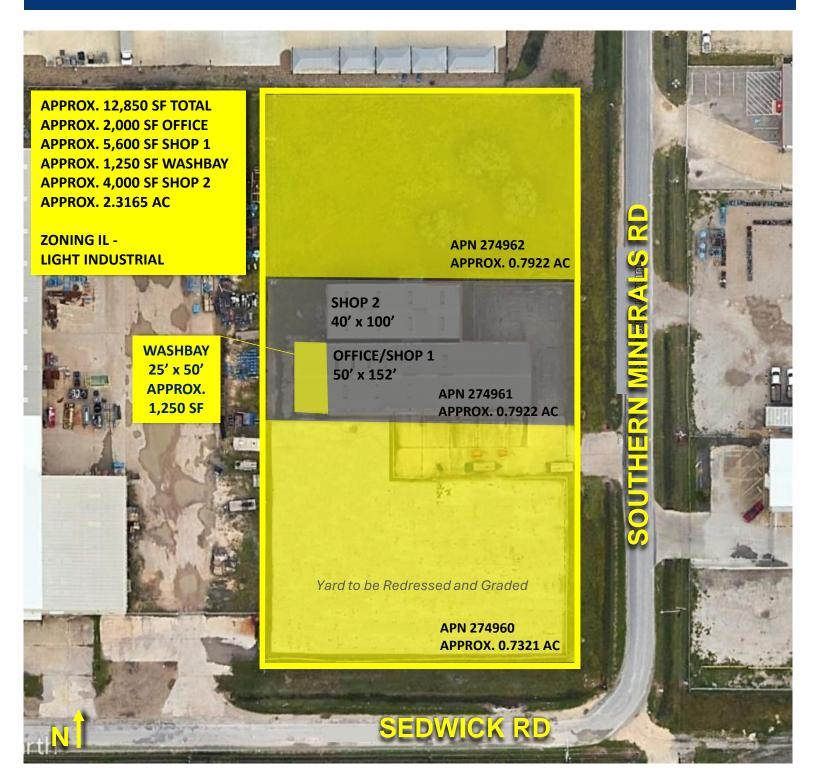



































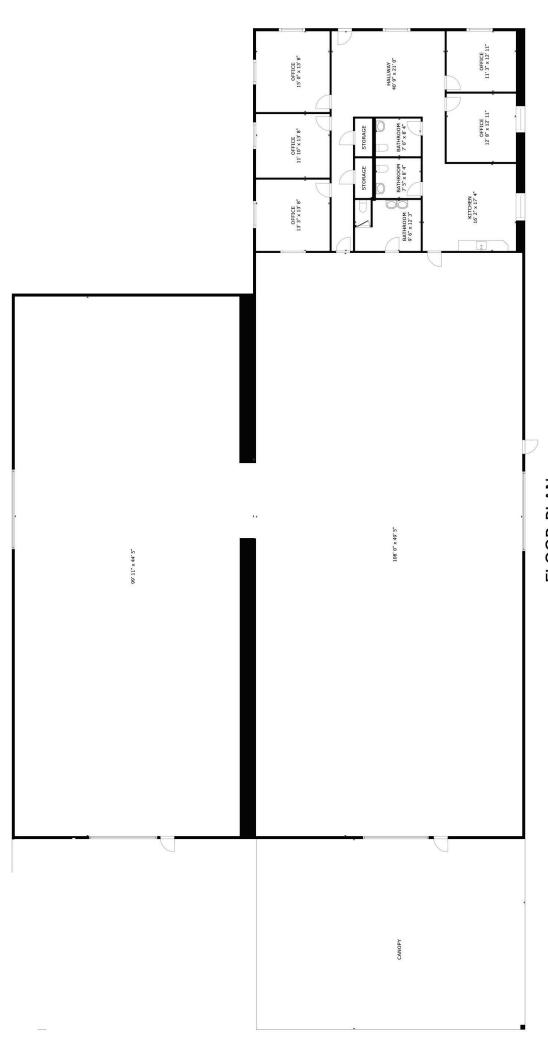














FLOOR PLAN

GROSS INTERNAL AREA FLOOR PLAN 11,786 sq.ft. EXCLUDED AREAS: CANOPY.

TOTAL: 11,786 sq.ft. SIZES AND DIMENSIONS ARE APPROXIMATE, ACTUAL MAY VARY.

LAND TITLE SURVEY OF A 2.330 ACRE TRACT BEING ALL OF LOT 9B, LOT 9C, AND LOT 9D, BLOCK B, "OCKER ADDITION" AS SHOWN ON THE PLAT RECORDED IN VOLUME 48, PAGE 1, MAP RECORDS NUECES COUNTY, TEXAS. GRAPHIC SCALE SCALE 1" = 50'FOUND SØR REBAR FOR COMMON CORNER OF LOT G, BLOCK B, "OCKER TRACT, V.2.7, F.10B, M.R.N.C.T. AND LOT, 7, BLOCK B, "OCKER ADDN. "V.4.7, P.4. M.R.N.C.T. BEARS NOW 30 399W 722.75, (PLAT 722.21) LOT 8, BLOCK B, "LOTS 8 & 9 BLK.-B, (IN FEET) OCKER ADDITION" VOL. 40, PGS. 79-80, M.R.N.C.T. BUYER: RIEB PROPERTIES, LLC FENCE 0.9' OUTSIDE PROPERTY LINE FENCE 2.0' OUTSIDE GF NO.: 240247176 (04-26-2024) PROPERTY LINE N89° 56' 00"E 239.00' (PLAT) N89° 23' 15"E 239.00' (MEAS) FENCE 1.5' INSIDE PROPERTY LINE BL 0,0 20 TOLOD

2.330 ACRES 101,352 S.F.

ONE

STORY

METAL

BUILDING

CONCRETE

Jorge

CONC.

TOLOB

20' B.L.

NOTES: SCHEDULE "B" ITEMS: c.) - m.) BLANKET EASEMENTS

OF TE

RONALD E. BRISTER

5407

JOB NO. 240761

S89° 09' 17"W 238.04' (MEAS) S89° 42' 00"W 238.04' (PLAT)

SEDWICK ROAD

80' RIGHT OF WAY

20.0

425.41' (MEAS) (PLAT)

425.41'

12"W 4 27"W

N00° 02' 1 N00° 38' 2

Brister Surveying

5506 Cain Drive Corpus Christi, Texas 78411 Office 361-850-1800 Fax 361-850-1802

BY GRAPHIC PLOTTING ONLY, THIS PROPERTY

BY THE FEDERAL EMERGENCY MANAGEMENT MAPS. COMMUNITY PANEL: 48355C 0300 G OCTOBER 13, 2022 AND ☐ IS ☐ IS NOT LOCATED IN A DESIGNATED

is located within zone \underline{X} as defined

bristersurveying@corpus.twcbc.com Firm Registration No. 10072800

48.5

FENCE 0.7 INSIDE PROPERTY LINE

10.0

LOT 9A, BLOCK B, "LOTS 9A - 9D, BLOCK B,

OCKER ADDN." VOL. 48, PG. 1,

M.R.N.C.T.

FOUND
5/8" RE-BAR FOR SW
CORNER OF LOT 9A,
BLOCK B, "LOTS 9A. 9D,
BLOCK B, OCKER ADDN.",
VOL 48, PG. 1, M.R.N.C.T.
BEARS S89" 09" 17"W 237.81',
(PLAT 237.81')

X = WIRE FENCE

● = SET 5/8" RE-BAR (i) = FOUND 5/8" RE-BAR

= SET DRILL HOLE

100 YEAR FLOOD ZONE. DATE MAY 23, 2024

L1=S00° 38' 27"E

9.66' (MEAS) L1=S00° 02' 12"W

10.89' (PLAT)

CONCRETE DRIVEWAY

COV

CONC.

SOUTHERN MINERALS ROAD

80' RIGHT OF WAY

424.44' (MEAS) 424.44' (PLAT)

. 30' 39"E 10' 00"W

S00° 000

- 39.5

PORTION

OF LOT 9A

SURVEY NOTES:
1, TOTAL SURVEYED AREA IS 2330 ACRES.
2, MEASURED BEARINGS ARE BASED ON GLOBAL POSITIONING SYSTEM NAD 83 (93) 4205 DATUM.
3, SET 398 RE-BAR = STEEL RE-BAR SET WITH YELLOW PLASTIC CAP LABELED BRISTER SURVEYING.
4,) THIS SURVEY INCLUDES ONLY THE RESEARCH, INVESTIGATION, OR LOCATIONS OF SERVITUDES, EASEMENTS, RIGHT OF WAYS, OR UTILLTIES ON THIS PROPERTY AS LISTED ON SCHEDULE B OF THE TITLE COMMITMENT.

I, RONALD E. BRISTER DO HEREBY CERTIFY THAT THIS LAND

TITLE SURVEY WAS MADE ON THE GROUND THIS DAY MAY 22, 2024 AND SUBSTANTIALLY COMPLIES WITH THE CURRENT TEXAS

SOCIETY OF PROFESSIONAL SURVEYORS STANDARDS AND SPECIFICATIONS FOR A CATEGORY 1A, CONDITION III SURVEY.

20' B.L.

182.7



Information About Brokerage Services

Texas law requires all real estate licensees to give the following information about brokerage services to prospective buyers, tenants, sellers and landlords.

TYPES OF REAL ESTATE LICENSE HOLDERS:

- A BROKER is responsible for all brokerage activities, including acts performed by sales agents sponsored by the broker.
- A SALES AGENT must be sponsored by a broker and works with clients on behalf of the broker.

A BROKER'S MINIMUM DUTIES REQUIRED BY LAW (A client is the person or party that the broker represents):

- Put the interests of the client above all others, including the broker's own interests;
- Inform the client of any material information about the property or transaction received by the broker,
- Answer the client's questions and present any offer to or counter-offer from the client; and
- Treat all parties to a real estate transaction honestly and fairly.

A LICENSE HOLDER CAN REPRESENT A PARTY IN A REAL ESTATE TRANSACTION:

AS AGENT FOR OWNER (SELLER/LANDLORD): The broker becomes the property owner's agent through an agreement with the owner, usually in a written listing to sell or property management agreement. An owner's agent must perform the broker's minimum duties above and must inform the owner of any material information about the property or transaction known by the agent, including information disclosed to the agent or subagent by the buyer or buyer's agent.

AS AGENT FOR BUYER/TENANT: The broker becomes the buyer/tenant's agent by agreeing to represent the buyer, usually through a written representation agreement. A buyer's agent must perform the broker's minimum duties above and must inform the buyer of any material information about the property or transaction known by the agent, including information disclosed to the agent by the seller or seller's agent.

AS AGENT FOR BOTH - INTERMEDIARY: To act as an intermediary between the parties the broker must first obtain the written agreement of each party to the transaction. The written agreement must state who will pay the broker and, in conspicuous bold or underlined print, set forth the broker's obligations as an intermediary. A broker who acts as an intermediary:

- Must treat all parties to the transaction impartially and fairly;
- May, with the parties' written consent, appoint a different license holder associated with the broker to each party (owner and buyer) to communicate with, provide opinions and advice to, and carry out the instructions of each party to the transaction.
- Must not, unless specifically authorized in writing to do so by the party, disclose:
 - that the owner will accept a price less than the written asking price;
 - that the buyer/tenant will pay a price greater than the price submitted in a written offer; and
 - any confidential information or any other information that a party specifically instructs the broker in writing not to disclose, unless required to do so by law.

AS SUBAGENT: A license holder acts as a subagent when aiding a buyer in a transaction without an agreement to represent the buyer. A subagent can assist the buyer but does not represent the buyer and must place the interests of the owner first.

TO AVOID DISPUTES, ALL AGREEMENTS BETWEEN YOU AND A BROKER SHOULD BE IN WRITING AND CLEARLY ESTABLISH:

- The broker's duties and responsibilities to you, and your obligations under the representation agreement.
- Who will pay the broker for services provided to you, when payment will be made and how the payment will be calculated.

LICENSE HOLDER CONTACT INFORMATION: This notice is being provided for information purposes. It does not create an obligation for you to use the broker's services. Please acknowledge receipt of this notice below and retain a copy for your records.

The Gaines Organization, Inc.	9003379	N/A	(361)442-2825
Licensed Broker /Broker Firm Name or	License No.	Email	Phone
Primary Assumed Business Name			
Joshua Gaines	525644	josh@gainesorg.com	(361)442-2825
Designated Broker of Firm	License No.	Email	Phone
Licensed Supervisor of Sales Agent/ Associate	License No.	Email	Phone
Sales Agent/Associate's Name	License No.	Email	Phone
Buver	/Tenant/Seller/Landlord Initials	Date	

Regulated by the Texas Real Estate Commission

information available at www.trec.texas.gov